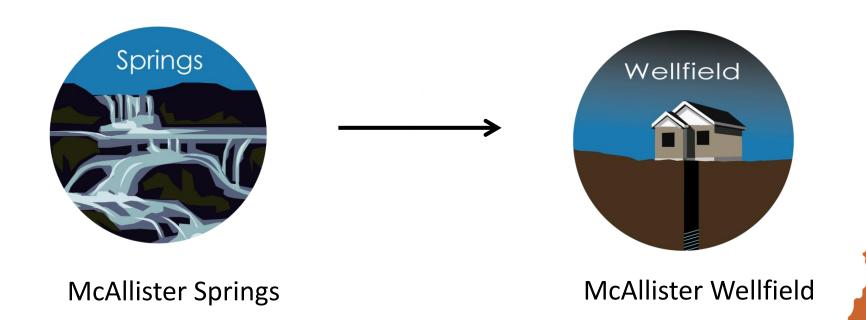
## Regional Approaches to Water Rights Mitigation


ARWA-WA Conference
September 2013
Rich Hoey, P.E., City of Olympia

## Olympia's Transition to New Water Source



## Why New Water Source?

- Replace McAllister
   Springs with a more
   protected source
   of supply
  - Surface water influence
  - Railway spill risk
  - Sea level rise
- Supply benefit



**McAllister Springs** 


### 17 Years In the Works

- Applied for water right change in 1995
- Significant investment in groundwater study and model

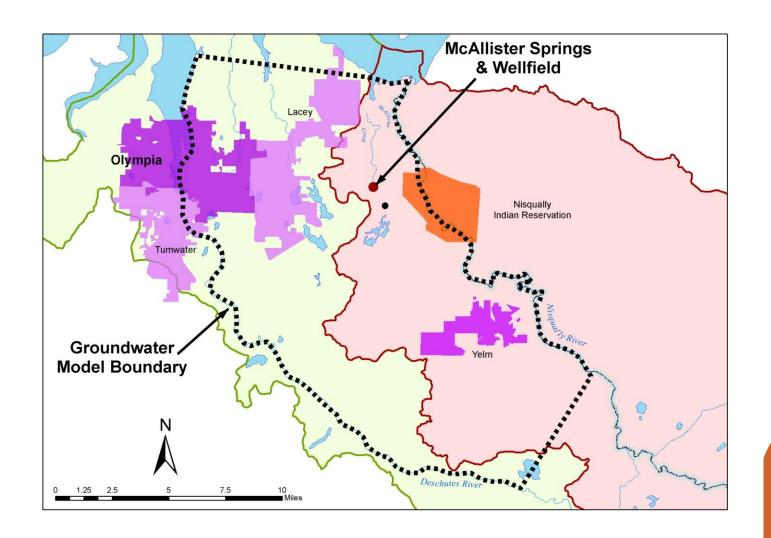


**McAllister Wellfield Property** 

 Challenging mitigation needs – way more complicated than originally thought



## Groundwater Modeling



## "Houston, we have a problem."

Water Body	Maximum Depletion (cfs)	% of Groundwater Flow	Peak Month
Nisqually River	7.21	6.4%	July
Deschutes River	0.37	0.3%	February
Tri-Lakes	0.23	1.5%	March
Lake St. Clair	0.12	0.8%	July-Aug
Woodland Creek	0.03	0.3%	Dec-Mar

### A Fork In The Road

Local municipalities simultaneously pursuing water rights in basin

- Olympia
- Lacey
- Yelm
- Tribes expressing concern



**Deschutes River** 

Regional coordination or go it alone?

## Regional Approach?

#### **PROS**

- Ecology push for regional solutions
- Tribes preference to engage regionally
- Coordinated modeling avoids "competing" versions
- More cost effective
- More robust and sustainable mitigation


#### **CONS**

- State only makes decisions on individual applications
- More parties to coordinate – slows things down
- Decision making is more challenging
- Difficulty when interests diverge
- Can generate more opposition

## Guiding Principles from City Council

- Take long-term 50-year view
- Provide safe and reliable water supply for future while protecting in-stream flows and aquifers
- Use limited water supplies efficiently
- Take collaborative, regional approach to water resources management

## Nisqually Watershed Plan



# Historic Partnership Olympia and Nisqually Tribe

- Joint Wellfield
- Shared mitigation
- Permanent protection of McAllister Springs
- Nisqually Stewardship Coalition



Mayor Mah and Chairman Iyall Sign Historic Agreement

## Regional Collaboration Olympia, Lacey and Yelm

- Coordinated modeling
- Joint mitigation
- Shared benefit of Wellfield to McAllister Creek
- Joint negotiations with Ecology and Tribes



## Regional Mitigation Across 2 Basins

#### Nisqually Basin

- Nisqually River (Nisqually Tribe, Lacey and Yelm)
- McAllister Creek (Lacey and Yelm)
- Lake St. Clair (Olympia)

#### Deschutes Basin

- Tri-Lakes (Olympia and Lacey)\*
- Woodland Creek (Olympia and Lacey)\*
- Deschutes River (Olympia, Lacey and Yelm)



**McAllister Creek** 

<sup>\*</sup>Yelm also involved to a very minor extent

### Nisqually River Mitigation

- "No Drill Zone" on Nisqually Reservation
- Habitat Restoration
- Dam Releases (Tacoma Power)



Alder Dam – Nisqually River

### Lake St. Clair Mitigation

 Purchase and retirement of upstream water right



Lake St. Clair

## Woodland Creek/Tri-Lakes Mitigation

- Focus entire mitigation on impaired Woodland Creek to improve conditions
  - Regional reclaimed water infiltration facility
  - Purchase of land and stream buffers



**Woodland Creek** 

 Impact to lakes challenging to even measure

## Deschutes River Mitigation

#### Irrigation Period – In-Kind

 Purchase and retirement of two irrigation water rights in upper reach

#### Non-Irrigation Period — Out-of-Kind

 Large riparian land purchase and habitat restoration



**Deschutes River** 

## Sheep Farm to Grow Salmon



- Sensitive upper Deschutes Basin
- 200 acre farmland
- Over a mile of river frontage
- Large spring and side channel
- Wetland restoration
- Water quality improvement



### Budd Inlet/Deschutes River Habitat Restoration Coalition

#### A Commitment to Restoration









#### Restoration Coalition MOU

- Habitat restoration fund of \$500K
- Funding used as match for larger habitat restoration projects.
- Strategic Plan for long term restoration priorities within the Watershed.
- Potential for other parties to join in the mission of this coalition.



**Deschutes River** 

## Water Right Approval

- January 2012 final approved water right change presented to Olympia City Council
  - Fully transfers McAllister Springs and nearby Abbot Springs water rights
  - Allows phased development over next 40 years for both City and Tribe
  - No appeals
- Significant package of new water rights also approved for City of Lacey and City of Yelm\*

<sup>\*</sup>Appeal still pending regarding Yelm's water rights









## Thank You